

# Rail BRRP Brisbane City - Redcliffe Peninsula

Go to website

#### **Direction**

Roma Street station, platform 7 — Kippa-Ring station, platform 2

22 stops

#### Open route schedule

Roma Street station, platform 7

Central station, platform 4

Fortitude Valley station, platform 2

Bowen Hills station, platform 2

Eagle Junction station, platform 2

Northgate station, platform 2

Virginia station, platform 3

Sunshine station, platform 3

Geebung station, platform 3

Zillmere station, platform 3

Carseldine station, platform 3

Bald Hills station, platform 3

Strathpine station, platform 3

Bray Park station, platform 3

Lawnton station, platform 3

Petrie station, platform 3

Kallangur station, platform 2

Murrumba Downs station, platform 2

Mango Hill station, platform 2

Mango Hill East station, platform 2

Rothwell station, platform 2

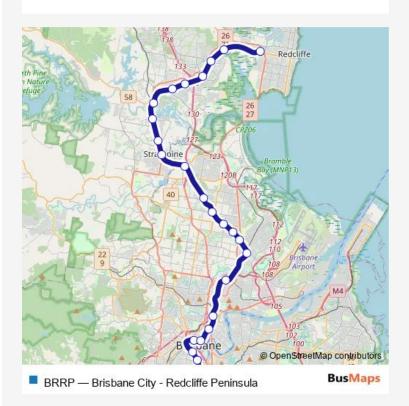
Route schedule Roma Street station, platform 7 — Kippa-Ring station, platform 2		
Monday	04:49-05:19	
Tuesday	04:49-05:19	
Wednesday	04:49-05:19	
Thursday	04:49-05:19	
Friday	_	
Saturday	_	
Sunday	_	

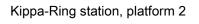
Route info

Direction: Roma Street station, platform 7

Stops: 22

Trip Duration: 1 hour 3 min





Boggo Road/Park Road station, platform 3 — Kippa-Ring station, platform 2

# 25 stops

### Open route schedule

Boggo Road/Park Road station, platform 3

South Bank station, platform 2

South Brisbane station, platform 2

Roma Street station, platform 7

Central station, platform 4

Fortitude Valley station, platform 2

Bowen Hills station, platform 2

Eagle Junction station, platform 2

Northgate station, platform 2

Virginia station, platform 2

Sunshine station, platform 2

Geebung station, platform 2

Zillmere station, platform 2

Carseldine station, platform 2

Bald Hills station, platform 2

Strathpine station, platform 2

Bray Park station, platform 2

Lawnton station, platform 2

Petrie station, platform 3

Kallangur station, platform 2

Murrumba Downs station, platform 2

Mango Hill station, platform 2

Mango Hill East station, platform 2

Rothwell station, platform 2

Route schedule Boggo Road/Park Road station, platform 3 — Kippa-Ring station, platform 2		
Monday	20:06-21:08	
Tuesday	20:06-21:08	
Wednesday	20:06-21:08	
Thursday	20:06-21:08	
Friday	_	
Saturday	_	
Sunday	_	

Route info

Direction: Boggo Road/Park Road station, platform 3

Stops: 25

Trip Duration: 1 hour 23 min



Boggo Road/Park Road station, platform 3 — Kippa-Ring station, platform 2

# 25 stops

### Open route schedule

Boggo Road/Park Road station, platform 3

South Bank station, platform 3

South Brisbane station, platform 3

Roma Street station, platform 6

Central station, platform 3

Fortitude Valley station, platform 2

Bowen Hills station, platform 2

Eagle Junction station, platform 2

Northgate station, platform 2

Virginia station, platform 2

Sunshine station, platform 2

Geebung station, platform 2

Zillmere station, platform 2

Carseldine station, platform 2

Bald Hills station, platform 2

Strathpine station, platform 2

Bray Park station, platform 2

Lawnton station, platform 2

Petrie station, platform 3

Kallangur station, platform 2

Murrumba Downs station, platform 2

Mango Hill station, platform 2

Mango Hill East station, platform 2

Rothwell station, platform 2

Route schedule Boggo Road/Park Road station, platform 3 — Kippa-Ring station, platform 2		
Monday	24:34-02:3 <sup>+1</sup>	
Tuesday	24:34-02:3 <sup>+1</sup>	
Wednesday	24:34-02:3 <sup>+1</sup>	
Thursday	24:34-02:3 <sup>+1</sup>	
Friday	_	
Saturday	_	
Sunday	_	

Route info

Direction: Boggo Road/Park Road station, platform 3

Stops: 25

Trip Duration: 1 hour 24 min



Boggo Road/Park Road station, platform 3 — Kippa-Ring station, platform 1

# 25 stops

### Open route schedule

Boggo Road/Park Road station, platform 3

South Bank station, platform 3

South Brisbane station, platform 3

Roma Street station, platform 6

Central station, platform 3

Fortitude Valley station, platform 2

Bowen Hills station, platform 2

Eagle Junction station, platform 2

Northgate station, platform 2

Virginia station, platform 2

Sunshine station, platform 2

Geebung station, platform 2

Zillmere station, platform 2

Carseldine station, platform 2

Bald Hills station, platform 2

Strathpine station, platform 2

Bray Park station, platform 2

Lawnton station, platform 2

Petrie station, platform 3

Kallangur station, platform 2

Murrumba Downs station, platform 2

Mango Hill station, platform 2

Mango Hill East station, platform 2

Rothwell station, platform 2

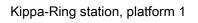
Route schedule Boggo Road/Park Road station, platform 3 — Kippa-Ring station, platform 1		
Monday	25:18-02:18 <sup>+1</sup>	
Tuesday	25:18-02:18 <sup>+1</sup>	
Wednesday	25:18-02:18 <sup>+1</sup>	
Thursday	25:18-02:18 <sup>+1</sup>	
Friday	_	
Saturday	_	
Sunday	_	

Route info

Direction: Boggo Road/Park Road station, platform 3

Stops: 25

Trip Duration: 1 hour 24 min



Boggo Road/Park Road station, platform 3 — Kippa-Ring station, platform 1

# 25 stops

### Open route schedule

Boggo Road/Park Road station, platform 3

South Bank station, platform 3

South Brisbane station, platform 3

Roma Street station, platform 7

Central station, platform 4

Fortitude Valley station, platform 2

Bowen Hills station, platform 2

Eagle Junction station, platform 2

Northgate station, platform 2

Virginia station, platform 2

Sunshine station, platform 2

Geebung station, platform 2

Zillmere station, platform 2

Carseldine station, platform 2

Bald Hills station, platform 2

Strathpine station, platform 2

Bray Park station, platform 2

Lawnton station, platform 2

Petrie station, platform 3

Kallangur station, platform 2

Murrumba Downs station, platform 2

Mango Hill station, platform 2

Mango Hill East station, platform 2

Rothwell station, platform 2


Route schedule Boggo Road/Park Road station, platform 3 - station, platform 1	— Kippa-Ring
Monday	19:51-21:38
Tuesday	19:51-21:38
Wednesday	19:51-21:38
Thursday	19:51-21:38
Friday	_
Saturday	_
Sunday	_

Route info

Direction: Boggo Road/Park Road station, platform 3

Stops: 25

Trip Duration: 1 hour 23 min



Boggo Road/Park Road station, platform 2 — Kippa-Ring station, platform 2

# 25 stops

### Open route schedule

Boggo Road/Park Road station, platform 2

South Bank station, platform 2

South Brisbane station, platform 2

Roma Street station, platform 6

Central station, platform 3

Fortitude Valley station, platform 2

Bowen Hills station, platform 2

Eagle Junction station, platform 2

Northgate station, platform 2

Virginia station, platform 2

Sunshine station, platform 2

Geebung station, platform 2

Zillmere station, platform 2

Carseldine station, platform 2

Bald Hills station, platform 2

Strathpine station, platform 2

Bray Park station, platform 2

Lawnton station, platform 2

Petrie station, platform 3

Kallangur station, platform 2

Murrumba Downs station, platform 2

Mango Hill station, platform 2

Mango Hill East station, platform 2

Rothwell station, platform 2

Route schedule Boggo Road/Park Road station, platform 2 — Kippa-Ring station, platform 2		
Monday	24:03 <sup>+1</sup>	
Tuesday	24:03 <sup>+1</sup>	
Wednesday	24:03 <sup>+1</sup>	
Thursday	24:03 <sup>+1</sup>	
Friday	_	
Saturday	_	
Sunday	_	

Route info

Direction: Boggo Road/Park Road station, platform 2

Stops: 25

Trip Duration: 1 hour 24 min

Kippa-Ring station, platform 2

BRRP Rail time schedules and route maps are available in an offline PDF at busmaps.com. Use the busmaps.com website to see live bus times, train schedule or subway schedule, and step-by-step directions for all public transit in Brisbane

The schedule is provided in the local timezone. Times with "(+1)" indicate departures on the next day.

PDF file created on 2024-12-20

2024 BusMaps.com - All Rights Reserved