

Tram 48 Victoria Harbour Docklands - North Balwyn

Go to website

Direction

D16-Harbour Esp/Collins St (Docklands) — 51-Balwyn Rd/Doncaster Rd (Balwyn North)

45 stops

Open route schedule

D16-Harbour Esp/Collins St (Docklands)

D15-Batman's Hill/Collins St (Docklands)

D14-Southern Cross Station/Collins St (Docklands)

1-Spencer St/Collins St (Melbourne City)

3-William St/Collins St (Melbourne City)

5-Elizabeth St/Collins St (Melbourne City)

6-Melbourne Town Hall/Collins St (Melbourne City)

7-Exhibition St/Collins St (Melbourne City)

8-Spring St/Collins St (Melbourne City)

9-Lansdowne St/Wellington Pde (East Melbourne)

10-Jolimont Rd/Wellington Pde (East Melbourne)

11-Jolimont Station-MCG/Wellington Pde (East Melbourne)

13-Simpson St/Wellington Pde (East Melbourne)

14-Punt Rd/Wellington Pde (Melbourne City)

15-Epworth Hospital/Bridge Rd (Richmond)

17-Bosisto St/Bridge Rd (Richmond)

18-Church St/Bridge Rd (Richmond)

19-Richmond Town Hall/Bridge Rd (Richmond)

20-Coppin St/Bridge Rd (Richmond)

21-Burnley St/Bridge Rd (Richmond)

Route schedule
D16-Harbour Esp/Collins St (Docklands) — 51-Balwyn
Rd/Doncaster Rd (Balwyn North)

Monday —

Tuesday —

Wednesday —

Thursday —

Friday 05:47-01:01 +1

Saturday —

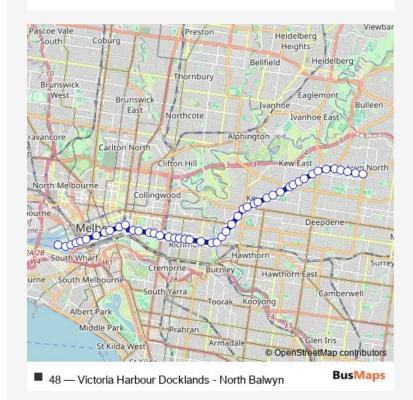
Sunday —

Route info

Direction: D16-Harbour Esp/Collins St (Docklands)

Stops: 45

Trip Duration: 0 hour 49 min



22-Yarra Bvd/Bridge Rd (Richmond)
23-Hawthorn Bridge/Bridge Rd (Hawthorn)
24-Grattan St/Church St (Hawthorn)
25-Brook St/Church St (Hawthorn)
26-Barkers Rd/Church St (Hawthorn)
31-Stevenson St/High St (Kew)
32-Kew Junction/High St (Kew)
33-Kew Shopping Centre/High St (Kew)
34-Pakington St/High St (Kew)
35-Cobden St/High St (Kew)
36-Parkhill Rd/High St (Kew)
37-Kew Cemetery/High St (Kew)
38-Victoria Park/High St (Kew)
39-Harp Rd/High St (Kew)
40-Harp Village/High St (Kew East)
41-Clyde St/High St (Kew East)
42-Irymple Ave/High St (Kew East)
43-Kew High School/High St (Kew East)
44-Burke Rd/High St (Kew)
46-Wattle Ave/Doncaster Rd (Balwyn North)
47-North Balwyn Shopping Centre/Doncaster Rd (Balwyn North)
48-Sunburst Ave/Doncaster Rd (Balwyn North)
49-Cityview Rd/Doncaster Rd (Balwyn North)
50-Hill Rd/Doncaster Rd (Balwyn North)
51-Balwyn Rd/Doncaster Rd (Balwyn North)

Direction 51-Balwyn Rd/Doncaster Rd (Balwyn North) — D18-Bourke St/Collins St (Docklands) 47 stops Open route schedule 51-Balwyn Rd/Doncaster Rd (Balwyn North) 50-Dight Ave/Doncaster Rd (Balwyn North) 49-Buchanan Ave/Doncaster Rd (Balwyn North) 48-Osburn Ave/Doncaster Rd (Balwyn North) 47-North Balwyn Shopping Centre/Doncaster Rd (Balwyn North) 46-Wattle Ave/Doncaster Rd (Balwyn North) 44-Burke Rd/Doncaster Rd (Balwyn North) 43-Kew High School/High St (Kew East) 42-Woodlands Ave/High St (Kew East) 41-Station St/High St (Kew East) 40-Harp Village/High St (Kew East) 39-Harp Rd/High St (Kew East) 38-Victoria Park/High St (Kew East) 37-Kew Cemetery/High St (Kew) 36-Gladstone St/High St (Kew) 35-Charles St/High St (Kew) 34-Union St/High St (Kew) 33-Kew Shopping Centre/High St (Kew) 32-Kew Junction/High St (Kew) 31-Stevenson St/High St (Kew) 29-Barkers Rd/High St (Kew) 25-Brook St/Church St (Hawthorn) 24-Hill St/Church St (Hawthorn)

23-Hawthorn Bridge/Bridge Rd (Hawthorn)

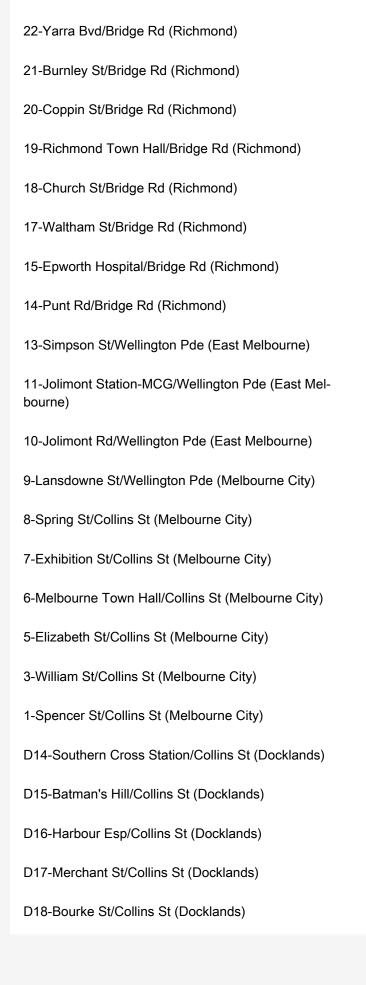
Route schedule 51-Balwyn Rd/Doncaster Rd (Balwyn North) — D18-Bourke St/Collins St (Docklands)	
Monday	_
Tuesday	_
Wednesday	_
Thursday	_
Friday	05:14-00:05
Saturday	_
Sunday	_

Route info

Direction: 51-Balwyn Rd/Doncaster Rd (Balwyn North)

Stops: 47

Trip Duration: 0 hour 44 min



Direction

D16-Harbour Esp/Collins St (Docklands) — 51-Balwyn Rd/Doncaster Rd (Balwyn North)

45 stops

Open route schedule

D15-Batman's Hill/Collins St (Docklands)

D14-Southern Cross Station/Collins St (Docklands)

1-Spencer St/Collins St (Melbourne City)

3-William St/Collins St (Melbourne City)

5-Elizabeth St/Collins St (Melbourne City)

6-Melbourne Town Hall/Collins St (Melbourne City)

7-Exhibition St/Collins St (Melbourne City)

8-Spring St/Collins St (Melbourne City)

9-Lansdowne St/Wellington Pde (East Melbourne)

10-Jolimont Rd/Wellington Pde (East Melbourne)

11-Jolimont Station-MCG/Wellington Pde (East Melbourne)

13-Simpson St/Wellington Pde (East Melbourne)

14-Punt Rd/Wellington Pde (Melbourne City)

15-Epworth Hospital/Bridge Rd (Richmond)

17-Bosisto St/Bridge Rd (Richmond)

18-Church St/Bridge Rd (Richmond)

19-Richmond Town Hall/Bridge Rd (Richmond)

20-Coppin St/Bridge Rd (Richmond)

21-Burnley St/Bridge Rd (Richmond)

22-Yarra Bvd/Bridge Rd (Richmond)

23-Hawthorn Bridge/Bridge Rd (Hawthorn)

24-Grattan St/Church St (Hawthorn)

25-Brook St/Church St (Hawthorn)

Route schedule D16-Harbour Esp/Collins St (Docklands) — 51-Balwyn Rd/Doncaster Rd (Balwyn North)		
Monday	05:47-00:04 ⁺¹	
Tuesday	05:47-00:04 ⁺¹	
Wednesday	05:47-00:04 ⁺¹	
Thursday	05:47-00:04 ⁺¹	
Friday	_	
Saturday	05:48-01:13 ⁺¹	
Sunday	08:13-00:19 ⁺¹	

Route info

Direction: D16-Harbour Esp/Collins St (Docklands)

Stops: 45

Trip Duration: 0 hour 46 min



Direction 51-Balwyn Rd/Doncaster Rd (Balwyn North) — D18-Bourke St/Collins St (Docklands) 47 stops Open route schedule 51-Balwyn Rd/Doncaster Rd (Balwyn North) 50-Dight Ave/Doncaster Rd (Balwyn North) 49-Buchanan Ave/Doncaster Rd (Balwyn North) 48-Osburn Ave/Doncaster Rd (Balwyn North)

North)

47-North Balwyn Shopping Centre/Doncaster Rd (Balwyn

46-Wattle Ave/Doncaster Rd (Balwyn North)

44-Burke Rd/Doncaster Rd (Balwyn North)

43-Kew High School/High St (Kew East)

42-Woodlands Ave/High St (Kew East)

41-Station St/High St (Kew East)

39-Harp Rd/High St (Kew East)

40-Harp Village/High St (Kew East)

38-Victoria Park/High St (Kew East)

37-Kew Cemetery/High St (Kew)

36-Gladstone St/High St (Kew)

35-Charles St/High St (Kew)

34-Union St/High St (Kew)

32-Kew Junction/High St (Kew)

31-Stevenson St/High St (Kew)

29-Barkers Rd/High St (Kew)

25-Brook St/Church St (Hawthorn)

23-Hawthorn Bridge/Bridge Rd (Hawthorn)

24-Hill St/Church St (Hawthorn)

33-Kew Shopping Centre/High St (Kew)

51-Balwyn Rd/Doncaster Rd (Balwyn North) — D18-Bourke St/Collins St (Docklands)	
Monday	05:14-23:07
Tuesday	05:14-23:07
Wednesday	05:14-23:07
Thursday	05:14-23:07
Friday	05:14-00:05 ⁺¹
Saturday	05:15-00:24 ⁺¹
Sunday	05:14-23:14


Route info

Route schedule

Direction: 51-Balwyn Rd/Doncaster Rd (Balwyn North)

Stops: 47

Trip Duration: 0 hour 44 min



Direction

D18-Bourke St/Collins St (Docklands) — 51-Balwyn Rd/Doncaster Rd (Balwyn North)

47 stops

Open route schedule

D18-Bourke St/Collins St (Docklands)

D17-Merchant St/Collins St (Docklands)

D16-Harbour Esp/Collins St (Docklands)

D15-Batman's Hill/Collins St (Docklands)

D14-Southern Cross Station/Collins St (Docklands)

1-Spencer St/Collins St (Melbourne City)

3-William St/Collins St (Melbourne City)

5-Elizabeth St/Collins St (Melbourne City)

6-Melbourne Town Hall/Collins St (Melbourne City)

7-Exhibition St/Collins St (Melbourne City)

8-Spring St/Collins St (Melbourne City)

9-Lansdowne St/Wellington Pde (East Melbourne)

10-Jolimont Rd/Wellington Pde (East Melbourne)

11-Jolimont Station-MCG/Wellington Pde (East Melbourne)

13-Simpson St/Wellington Pde (East Melbourne)

14-Punt Rd/Wellington Pde (Melbourne City)

15-Epworth Hospital/Bridge Rd (Richmond)

17-Bosisto St/Bridge Rd (Richmond)

18-Church St/Bridge Rd (Richmond)

19-Richmond Town Hall/Bridge Rd (Richmond)

20-Coppin St/Bridge Rd (Richmond)

21-Burnley St/Bridge Rd (Richmond)

22-Yarra Bvd/Bridge Rd (Richmond)

23-Hawthorn Bridge/Bridge Rd (Hawthorn)

Route schedule D18-Bourke St/Collins St (Docklands Rd/Doncaster Rd (Balwyn North)) — 51-Balwyn
Monday	05:44-00:01
Tuesday	05:44-00:01 ⁺¹
Wednesday	05:44-00:01 ⁺¹
Thursday	05:44-00:01 ⁺¹
Friday	05:44-00:58

05:45-01:10⁺¹

05:44-00:16⁺¹

Route info

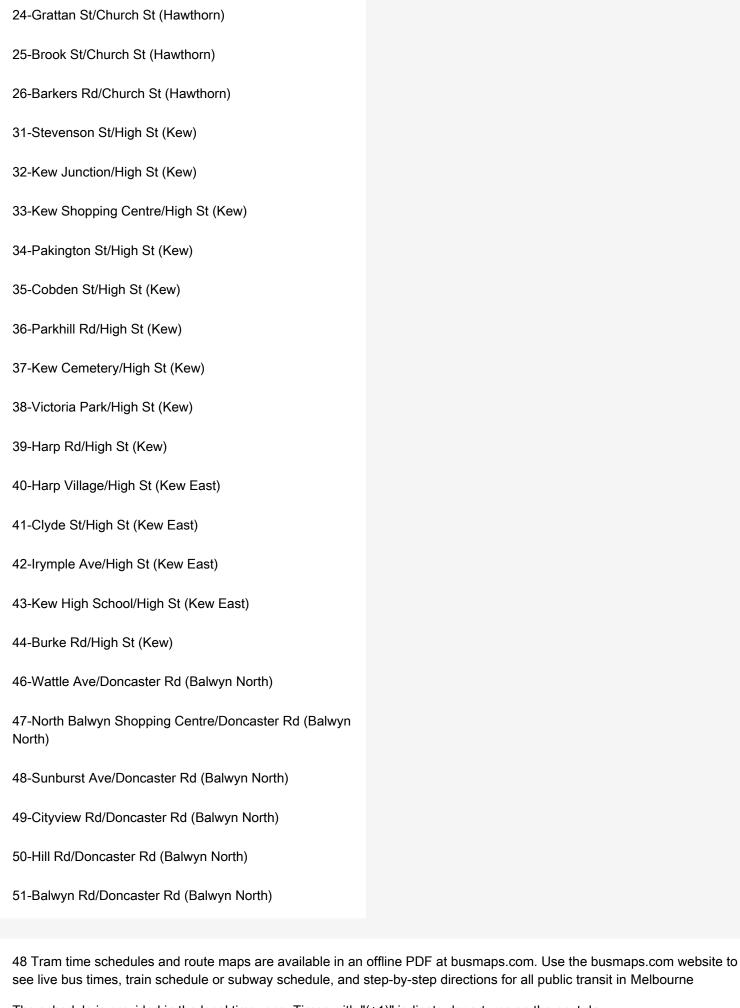
Saturday

Sunday

Direction: D18-Bourke St/Collins St (Docklands)

Stops: 47

Trip Duration: 0 hour 50 min



The schedule is provided in the local timezone. Times with "(+1)" indicate departures on the next day.

PDF file created on 2025-01-16

2024 BusMaps.com - All Rights Reserved